REPORT FOR WESTERN AREA PLANNING COMMITTEE

Date of Meeting	28 September 2022			
Application Number	PL/2022/03938			
Site Address	Plot D2, Land at Kingdom Avenue, Westbury			
Proposal	Construction and operation of a 7.5mw gas peaking generation plant, to include an electrical substation, gas kiosk, gas engines, access, CCTV, lighting and associated works (Resubmission of 20/10440/FUL)			
Applicant	Mr Daniel Thomas			
Town/Parish Council	WESTBURY TOWN COUNCIL			
Electoral Division	Westbury West - Cllr Matthew Dean			
Grid Ref	385687 - 152383			
Type of application	Full Planning			
Case Officer	e Officer David Cox			

Reason for the application being considered by Committee

The application is before the Committee because it is a re-submission of an earlier planning application (20/10440/FUL) which was refused by the Committee. It is, therefore, appropriate for the Committee to decide the case again.

1. Purpose of Report

The purpose of this report is to assess the merits of the proposal against the policies of the development plan and other material considerations and to consider the recommendation that the application should be approved subject to conditions.

2. Report Summary

The key determining planning issues are considered to be:

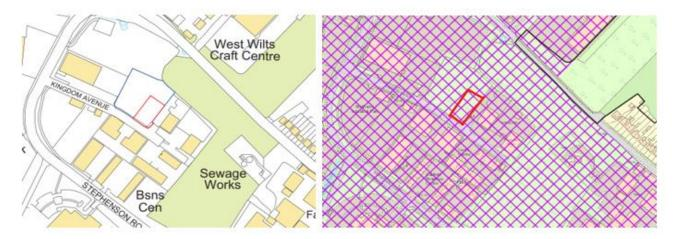
- The Principle of Development,
- Supporting Energy Supply and Impact on Climate Change/Carbon Neutrality,
- Environmental Impacts (especially air quality),
- Neighbouring Impacts;
- Highway Impacts;
- Impact upon the setting of a local Heritage Asset,
- flood risk and
- · ecology impacts

Westbury Town Council objects to the application. Dilton Marsh Parish Council objects to the application. Five third parties object to the application.

3. Site Description

The red lined extent of the application site is shown below left – it is a 0.1-hectare parcel of land that is currently formed as hardstanding, and is located on the north side of Kingdom Avenue within the established settlement limits of Westbury and within the Brook Lane and North Acre Trading Estate (which is an existing Employment Allocation).

The map insert (below right) shows by way of purple hatching the Employment Allocation. Neighbouring buildings on the plan and map are existing industrial units.



The nearest residential properties to the site (which is shown by a black dot on the below plan) are about 220 metres distant and separated by the Royal Mail sorting office and Storridge Road – which is the main thoroughfare serving the industrial estate:



The application site is not at risk of flooding (being Flood Zone 1). It was used for car parking associated with a car auctioneering business which operates from a unit approximately 100 metres to the west (as shown on the google map image below). This use has ended with the application site now vacant.



Google Aerial image of the site circa 2021

4. Planning History

W97/0903/OUT – Industrial Park (outline) – Approved with conditions

W/00/00447/REM - Erection of industrial units (Use Classes B1, B2, B8) car parking and infrastructure – approved with conditions

W/00/00825/FUL - Removal of condition 12 of outline planning permission W97/0903/OUT and condition 10 of outline planning permission W99/1499 (requirement to include adequate access and land for the provision of a rail terminal) – Approved with conditions

W/04/01865/REM - Factory and offices - Approved with conditions

W/08/01844/FUL - Proposed B2 and B8 units with car parking - Approved with conditions

20/10440/FUL - Full planning application for the construction and operation of a 7.5MW gas peaking generation plant, to include an electrical substation, gas kiosk, gas engines, access, CCTV, lighting and associated work - refused by West Planning Committee on 9 March 2022 for the following reason;

"The proposal, by reason of its scale and nature in proximity to the Westbury Air Quality Management Area, would exacerbate an area of existing poor air quality. The proposed mitigation measure would not, in practice, offset the nitrogen dioxide emissions effectively and would therefore fail to make a positive contribution to

the aims of the Air Quality Strategy. The proposal would also, therefore, fail to protect public health, environmental quality and amenity contrary to adopted Wiltshire Core Strategy Core Policy 55"

There have been 3 specific planning permissions granted for this site for industrial units since 2000 but none of them have been implemented.

It is also of note that across Wiltshire several gas-fired power plants have been approved since the adoption of the Core Strategy in 2015. These include: -

15/08809/FUL - Proposed standby generator compound to include steel acoustic lined containers, external fuel tanks, transformers and acoustic fencing, in order to provide backup power to the National Grid – Roundponds Farm, Shurnhold Melksham - Approved by WAPC on 16 March 2016, subject to conditions.

17/10343/FUL - Proposed installation of a 7.5MW flexible gas-fired power generation plant with associated works and infrastructure - Land at Clark Avenue Porte Marsh Industrial Estate, Calne - Approved by officers using delegated powers on 22 December 2017, subject to conditions.

17/10832/FUL - Proposed installation of a 7.5MW flexible gas-fired power generation plant with associated works and infrastructure - Land at Riverside Mot Centre Bradford Road, Melksham - Approved by officers using delegated powers on 4 July 2019, subject to conditions.

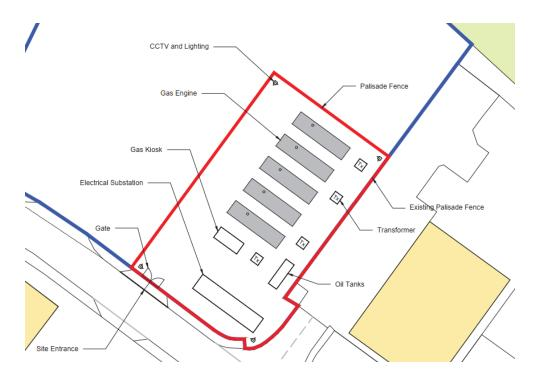
18/10082/FUL - Proposed demolition of existing building and installation of a 7.5MW flexible power generation plant with associated works and infrastructure - Unit 1 Lanes Farm Marlborough Road, Royal Wootton Bassett - Approved by officers using delegated powers on 14 June 2019, subject to conditions.

19/10947/FUL - Installation of a temporary (25 years) Gas-Powered Standby Generation Facility, Ancillary Infrastructure and Equipment and Access - Land at Hawkeridge Road, Westbury – Approved by officers using delegated powers on 1 July 2021, subject to conditions.

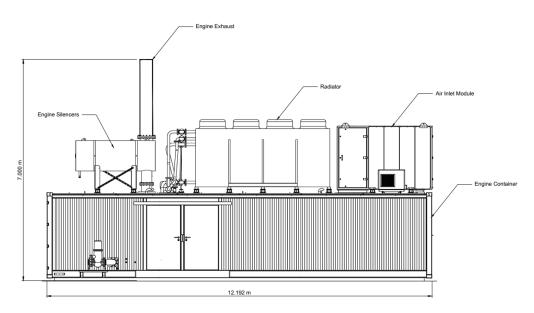
5. The Proposal

This application seeks full planning permission for the construction and operation of a 7.5MW gas peaking generation plant, to include an electrical substation, gas kiosk, gas engines, access, CCTV, lighting and associated works.

The 5 proposed gas engines would measure approximately 12.2 metres long by 3 metres wide. The main steel container and plant would be approximately 4.9m high, with an exhaust stack of 7 metres height. The Electrical Substation building would be approximately 3.5m high with the gas kiosk and oil tank approximately 2.5m and 2.1m high. The existing palisade fencing on the southern and eastern boundaries would be extended to enclose the site from the adjacent (and remaining) car parking area.



Proposed Site Plan



Proposed Gas Engine Elevation plans

The supporting planning statement for this application explains on pages 9-10 (and 20) that:

"Gas-fired peaking plants are power plants designed to balance the fluctuating power requirement in the electricity network and operate during periods of high-level demand for electricity or shortfalls of electricity supply.

This demand and supply variation is due to the increase in renewable energy sources (wind and solar) connected to the electricity grid as part of the UK's effort to cut CO2 emissions. As such, these sometimes

intermittent and unpredictable renewable sources of power pose a risk to increased fluctuations in energy supply.

The Department for Business, Energy & Industrial Strategy stated that in the first quarter of 2020 renewable energy made up 47% of the UK's electricity generation.

Peaking power plants provide important balancing services where weather conditions prevent output either when the wind isn't blowing, or the sun isn't shining. Peaking plants address this imbalance and reduce stress on the electricity grid, providing power stability – to potentially avoid blackouts and maintain the security of electricity supply.

The peaking plants operate in standby mode when not in use and are called to operate by the electricity grid when there is a demand to supply electricity.

The development will be supported with the provision of a service yard large enough to serve an HGV.

The proposed development would support up to 6 jobs at G2 Energy/Eclipse Energy Generation with 3 engineers performing weekly inspections and general maintenance duties throughout the year. Further to this, the leasing of the land for the proposed development provides an additional funding stream to financially support the car auction business.

A new access to serve the development from Kingdom Avenue is proposed and is shown on drawing ADC2420-DR-001-P5 (Proposed Access Junction Layout). The junction shows appropriate visibility splays of 2.4m x 43m and a 8m Footway Crossover Type Access. Drawing ADC2420-DR-051-P4 (Swept Path Analysis) shows that it is possible for a 18m low loader to turn both left and right into the site safely. A Construction Traffic Management Plan has also been prepared and is submitted as part of the planning application, it provides further information in relation to the construction phase of the development and details:

- The proposal timescales and vehicles associated with the proposeddevelopment including likely sizes and frequency.
- The suitability of the site access; and
- · Proposed routing and onsite arrangements".

The Gas Engines as proposed [would have] the following elements Engine Container; Air Inlet Module, Radiator, Engine Exhaust; and Engine Silencer. The engines [would] extend 12.2 metres in length and to the top of exhaust reach 7 metres. The engines [would be] housed in a steel container finished Green (RAL 6018). Details of the Gas Engines can be found on drawings G086-28-05 Rev O - Gas Engine Elevation (with stack) and G086-28-04 - Gas Engine Plan and Isometric.

A noise mitigation solution for all five generators is proposed. The solution detailed within J420_Container_SuSi__LpA55dBA_10m is proposed for all five engines and ensures that internal noise levels and external noise levels are within the recommended criteria and all indicate a Low Impact at the nearby residential receptors during both the daytime and night time periods.

Since the previous submission the specification of the Gas Engines proposed have been updated. The engine manufacturers have produced an updated specification sheet (JGC420GS-NL C02) for the engines which demonstrates an increased electrical efficiency of 42.5% which will subsequently result in a lower exhaust gas flow rate and lower NO2 emissions. This is an increase in efficiency of 0.9% on the previous scheme.

The Gas Kiosk proposed [would] be 5.6metres length by 2.5m width reaching a height of 2.9 metres... [and would] be constructed of Glass Reinforced Plastic and be finished in Hollybush Green 14-C-39 BS4800 in a gelcoat. Details of the Gas Kiosk are shown on drawing G086-28-06 Rev O - Gas Kiosk Plan and Elevations.

The Electrical Substation [would be] located toward the front of the site [and would be] 15 metres in length by 3.5 metres in width...[and] 3.5 metres in height. The substation [would] house a HV Switch Room, a Control Room, a Meter Room and a DNO Room. The substation [would] be constructed of Glass Reinforced Plastic and be finished in Hollybush Green 14-C-39 BS4800 in a gelcoat. Details of the substation are shown on drawings G086-28-07 Rev O – Electrical Substation Plan and G086-28-08 Rev O - Electrical Substation Elevations.

The oil tanks are [proposed to be] 6 metres in length by 2.1 metres in width. The tanks would be 1.6 metres in height... [and would comprise] two chambers for capacity for 500ltrs of clean and dirty oil. The tanks would be constructed of steel and finished in Hollybush Green. Details of the oil tanks are shown on drawing G086-28-09 Rev O - Oil Tanks Plan and Elevations.

The Transformers proposed are 1.8m in length by 1.9m in width with a height of 2.2 metres. The transformers [would] be painted in dark [admiral] grey. Details of the transformers are shown on drawing G086-28-10 Rev O – Transformer.

The boundary of the site is proposed to consist of silver steel palisade fencing and gate to match the existing landowner boundary fence. Details of which are shown on drawing G086-28-12 Rev O - Gate and Fence Elevation.

The CCTV / Lighting columns are proposed to be located in the four corners of the site into the development. The columns are proposed to [be] circa 4 metres in height. Details of which are shown on drawing G086-28-11 Rev O - CCTV and Lighting.

The application has been supported by the following documents: -

Planning Statement – dated May 2022

Tetra Tech – Air Quality Assessment – dated May 2022

Avian Ecology Ecological Assessment Report – 13 November 2020

Avian Ecology Bio-diversity Enhancement Strategy – dated 12 September 2021

Construction Traffic Management Plan – dated November 2020

Heritage Statement – dated November 2020

Tetra Tech Noise Statement – dated November 2020

Tetra Tech (784-A118713) Response to noise concerns Statement – dated 11 February 2021

Supplementary Noise Document "J420 SuSi Container Concept Review" – dated 6 July 2016

6. Planning Policy

National Context:

- The National Planning Policy Framework 2021 (NPPF)
- The Noise Policy Statement for England (NPSE)
- Planning Practice Guidance (PPG)

National Policy Statements and Policy Documents & Guidance

- National Policy Statement (NPS) for Energy (EN-1) (July 2011) presented to Parliament pursuant to Section 6(9) of the Planning Act 2008.
- National Policy Statement for Fossil Fuel Electricity Generating Infrastructure (EN-2) (July 2011)
 The Energy White Paper 'Powering our net zero future' (December 2020)
- Net Zero Strategy: Building Back Greener (October 2021)
- Draft Overarching National Policy Statement for Energy (EN-1) September 2021 (not adopted)
- House of Commons Business, Energy and Industrial Strategy Committee Report Revised (Draft)
 National Policy Statement for Energy (22 February 2022)
- British Energy Security Strategy (April 2022)

In the British Energy Security Strategy April 2022 (which was published after application no. 20/10440/FUL was considered by the NAPC), the forward from the former Prime Minster states -

"But if we're going to get prices down and keep them there for the long term, we need a flow of energy that is affordable, clean and above all, secure. We need a power supply that's made in Britain, for Britain – and that's what this plan is all about.

We're not going to try and turn back the clock to the days when we choked our streets and our atmosphere with filthy fumes and ever-rising levels of climate-imperilling carbon dioxide.

Instead, we're going to take advantage of Britain's inexhaustible resources of wind and - yes - sunshine.

We're going to produce vastly more hydrogen, which is easy to store, ready to go whenever we need it, and is a low carbon superfuel of the future.....

And as even the most evangelistic environmentalist would concede that we can't simply pull the plug on all fossil fuels overnight without the lights going out all over Europe, we're going to make better use of the oil and gas in our own backyard by giving the energy fields of the North Sea a new lease of life."

The Draft September 2021 Overarching National Policy Statement for Energy (EN-1) further states that "gaseous fuels have a key role in the UK energy landscape, accounting for around 28% of primary energy demand in 2019. They are used in the domestic sector for heating and cooking; in the industrial sector, as a source of energy and as a feedstock and, in the power generation sector, as a reliable source of flexible generating capacity" (para 3.4.1).

Overarching National Policy Statement for Energy (EN-I) Natural Gas Gas Supply Electricity Renewable Energy Infrastructure and Generating Networks Infrastructure Infrastructure Gas and Oil Infrastructure (EN-3) Pipelines (EN-4) (EN-2) (EN-5) Appraisal of Sustainability reports for EN-1 to EN-5 Habitats Regulations Assessment reports for EN-1 to EN-5

The draft Government publication leads on to stress that "We need a diverse mix of gas supply infrastructure including pipelines, storage and reception facilities in order to meet our energy objectives. Our gas infrastructure must, amongst other things, be sufficient to:

- meet 'peak' demand for gas. Gas market participants may aim to have some "redundancy" in their supply arrangements, above the minimum amount to meet peaks, to manage the risk that other capacity may not be available (for example, where undergoing maintenance)
- · allow for a sustained delivery of large volumes of gas, for example, demand over a particularly cold winter
- provide access to the most competitive gas supplies. Because the price of gas sources will vary over time, this leads to some redundancy in gas supply infrastructure. Market participants may therefore see distinct value in having access to gas from different sources imports by pipeline, imports as LNG, and gas from storage (especially close-to-market)" (EN-1 paragraph 3.4.2).

The final revised NPS has yet to be laid before Parliament, but the Business, Energy and Industrial Strategy Committee Report (February 2022) set out a series of recommendations for the revised NPS to adopt or take into account and specifically notes in paragraph 35 (with added Officer emphasis);

"Many of the proposed changes to the NPS are designed to build more flexibility into the policy framework to reflect the fact that the future energy generation mix will be more complex with energy coming from a wider range of sources (for example renewables, low carbon, hydrogen, with residual use of unabated natural gas and crude oil fuels for heat, electricity, transport and industrial applications) and these will all play a role in the transition to net zero."

Local Context:

- The Wiltshire Core Strategy (adopted Jan 2015): CP1 Settlement Strategy; CP2 Delivery Strategy; CP3 Infrastructure Requirements; CP32 Spatial Strategy Westbury; CP35 Existing Employment Sites; CP50 Biodiversity and geodiversity; CP55 Air Quality; CP57 Ensuring High Quality Design and Place Shaping; CP58 Ensuring the conservation of the historic environment; CP60 Sustainable Transport; CP61 Transport and New Development; CP64 Demand Management; CP67 Flood Risk
- Air Quality Strategy for Wiltshire 2019-2024
- Air Quality Action Plan for Wiltshire (June 2015)

- Air Quality Action Plan for Wiltshire review document (draft consultation phase due circa late 2021)
- Draft Air Quality SPD (revisions still in preparation)
- The Wiltshire Local Transport Plan (LTP) and Car Parking Strategy
- Trowbridge Bat Mitigation Strategy
- The emerging Westbury Neighbourhood Plan (at call for sites stage with the emerging Plan having no material weight for this application)
- Wiltshire's Community Infrastructure Levy Planning Obligations Supplementary Planning Document (Planning Obligations SPD)
- Wiltshire's Community Infrastructure Levy Charging Schedule (Charging Schedule)
- Wiltshire's Community Infrastructure Levy Funding list

7. Consultations

Westbury Town Council – Objects for the following reasons:

- Does not comply with Core Policy 55 by adding to the air pollution levels in the Westbury area
- Does not comply with the Climate Emergency policies and announcements by Wiltshire Council and Westbury Town Council
- Concerned about the cumulative effects of pollution, given other existing and planned processes in the area
- Lack of clarity on transport impacts the applicant should be clear about the frequency and type of vehicles expected to enter and leave the plant.
- The proposed use of this plot would not result in an increase of meaningful employment. This plot is currently a managed car park and staffing is already needed to manage this. The proposed technology at this plant will be largely automated and not result in increased employment as claimed by the applicant
- There are a number of other processes which could run this plant which the applicant has failed to consider burning of fossil fuels is contrary to Core Policy 55
- The applicant has failed to consult with other businesses and premises in the surrounding area on the impacts of odour, noise and associated deliveries
- This application has little benefit to the local community whilst having the potential to inflict a great deal of impact

Dilton Marsh Parish Council - Objects on the following basis:

- No evidence that it will support growth, innovation or improve productivity
- No evidence that it enhanced the natural or built environment and no help in mitigating and adapting to climate change
- This will increase greenhouse gases contrary to Wiltshire Council commitment to seek to make Wiltshire carbon neutral by 2030
- No consideration given to battery storage instead

Wiltshire Council Spatial Planning Officer – No further comments to those made for 20/10440/FUL;

No objection. The main issue in this case is whether or not the proposed development would be acceptable in principle, with particular regard to Wiltshire Core Strategy policies - CP1, CP2, CP32 and CP35.

Gas peaking plants, such as the one proposed, provide important balancing services where weather conditions prevent output from renewable sources, either because the wind isn't blowing, or the sun isn't shining. Peaking plants address this imbalance and reduce stress on the electricity grid, providing power stability to help avoid blackouts and maintain the security of electricity supply. As the grid is evolving to

become decarbonised and more responsive to demand fluctuations, it will require investment to maintain supply which will take time. To ensure the grid is able to adapt and provide security of supply, it will need back-up sources of electricity and that's the role that peaking plants deliver.

Unlike base-load power plants, reserve peaking plants operate in standby mode when not in use and are only called to operate by the electricity grid when there is a demand to supply electricity. This is an important consideration as whilst developments such as that proposed rely on the burning of gas to generate electricity they only do so when needed (approximately 3000hrs per year on current forecasts).

The proposed development would be situated on 0.1ha of land used currently for the storage of cars within the West Wilts Trading Estate (WWTE). The entire WWTE lies within the limits of development for Westbury, a defined Market Town for the purposes of CP 1 and CP2, but is sufficiently distant from sensitive receptors so as not to generate environmental harm. Core Policies (CP) 32 and 35 of the Wiltshire Core Strategy identify the WWTE as a Principal Employment Area, a designation that seeks to protect such sites for B1, B2 and B8 uses.

Whilst industrial in character, the proposed development would not fall within the definitions of development covered by Use Classes B1*, B2 or B8. However, as a form of industrial process (i.e., the burning of gas to generate electricity), it would be reasonable to argue that the proposed development would not necessarily be out of place on what is a largely an industrial estate occupied by a range of industrial type uses.

CP35's primary role is to protect important employment sites for employments uses. That said, it presents criteria to assess proposals for the redevelopment of land currently, or last used for activities falling within Use Class B1, B2 and B8. The applicant has, in my opinion, satisfactorily addressed the five criteria in question, but for the purposes of this response I will deal with each in turn.

Criterion 1 requires any alternative development to generate the same number (or more) permanent jobs. As the application site is leased to a car auction company for the storage of cars and that use would persist on the majority of the leasehold land, then it would be reasonable to conclude that there would be no direct loss of employment should the proposed development be permitted. In fact, the development proposed would generate the additional employment of 6 jobs, including 3 engineers undertaking weekly maintenance of the gas peaking plant.

Criterion 2 seeks to ensure that where alternative development proposals would lead to the loss of more than 0.25ha of employment land, that an equivalent scale of provision is provided elsewhere in Westbury. The proposed gas peaking plant would occupy a footprint of 0.1ha of land and hence this criterion would not apply.

Criterion 3 seeks to ensure that any loss of a small proportion of employment floorspace would facilitate the redevelopment and continuation of employment uses on the greater part of the site. The proposed development would see the loss of 0.1ha of land that is not being intensively used for employment purposes. Moreover, the insertion of the Gas Peaking Plant would not materially affect any of the uses that surround it. If anything, the proposed development would redevelop a small proportion of land and generate jobs.

Criterion 4 aims to control the use of land that falls out of employment use where the operation of such uses has led to a significant detriment to the environment or amenity of the area. The land in question is largely under-utilised for employment uses. The proposed development would be operated and maintained to ensure it runs in accordance with specifications. It would also not be in continual operation and only ever used on demand as and when the grid requires additional energy.

Criterion 5 seeks to ensure that applications for alternative forms of development are supported by evidence to demonstrate that employment sites are no longer viable. Again, the proposed development would occupy 0.1ha of land within a significantly large industrial estate occupied by a multitude of employment uses.

Therefore, if permitted, the Gas Peaking Plant could not reasonably be seen as a threat to the overall economic future of the WWTE.

Notwithstanding that point, the proposed development would generate jobs, be self-sustaining for its operational life and based upon the evidence submitted, not lead to environmental harm.

In conclusion, whilst the proposed development would lead to a very small loss of employment land, there are material considerations that would support such a plant being located in the WWTE alongside a mix of employment uses and industrial type processes. In addition, the choice of site, with direct connectivity to the electricity grid it would serve would help deliver energy supply security at a point in time when the National Grid and District Network Operators are moving towards a decarbonised future which will take time and significant investment.

Note: The Use Class previously known as B1(a) no longer exists as it was subsumed into new Use Class E on 1 September 2020 following Government Planning reforms. Use Classes B1(b/c) remains in operation (correct at the time of writing).

Wiltshire Council Environmental Health Officer – No objection subject to s106 developer contributions

Air quality:

The development will lead to an annual Nitrogen Dioxide increases of 0.026 μg/m3 within the Westbury Air Quality Management Area.

The council's SPD (currently in the public consultation stage) states that where air quality deterioration is observed in an AQMA, this is likely to lead to an objection on air quality grounds unless suitable offsetting financial contributions via a Section 106 agreement can be agreed. The SPD states that financial contributions will be used as a contribution towards mitigation measures as set out within our Air Quality Action Plan. The principle of calculating a financial contribution is to identify the mitigation measures required to offset the additional 'residual' pollutant contribution from the development within the affected AQMA, and then costed, with a fairly related contribution to those costs being sought.

Section 5 of the council's AQAP contains a list of 'hard' measures within each AQMA that have been quantitatively assessed through detailed dispersion modelling software ADMS-Roads v5 (Advanced Dispersion Modelling Software, to predict pollutant concentrations within the AQMA following the application of each measure.

The following calculation is therefore appropriate to calculate the required financial contribution:

Individual annual nitrogen dioxide contribution	0.026 μg/m3
of proposed gas generator development to	
relevant receptors within the Westbury AQMA	
Air quality impact of traffic optimisation	1.2 μg/m3
measure in Westbury as set out with section 5	
of the AQAP	
Expected costs of traffic optimisation measure	£700,000.00

 $0.04 \div 1.2 = 2.16\%$

The individual NO2 Contribution is estimated to count towards 2.16% of the NO2 reductions associated with the junction optimisation measure.

The cost contribution therefore calculated as a % towards the cost of the traffic optimisation measure is £15,120.00. This is the required financial contribution for this application.

Reason: Core Policy 55 development proposals, which by virtue of their scale, nature or location are likely to exacerbate existing areas of poor air quality, will need to demonstrate that measures can be taken to effectively mitigate emission levels in order to protect public health, environmental quality and amenity. Mitigation measures should demonstrate how they will make a positive contribution to the aims of the Air Quality Strategy for Wiltshire and where relevant, the Wiltshire Air Quality Action Plan.

The National Planning Policy Framework (NPPF) 2021 establishes the national planning policy context. There is a heavy focus on sustainability. Paragraph 174 details:

"Development should, wherever possible, help to improve local environmental conditions such as air and water quality." Furthermore, paragraph 186 details planning policies and decisions should: "sustain and contribute towards compliance with relevant limit values or national objectives for pollutants, taking into account the presence of Air Quality Management Areas and Clean Air Zones, and the cumulative impacts from individual sites in local areas. "It is further stated:

"Opportunities to improve air quality or mitigate impacts should be identified, such as through traffic and travel management, and green infrastructure provision and enhancement. So far as possible these opportunities should be considered at the plan-making stage, to ensure a strategic approach and limit the need for issues to be reconsidered when determining individual applications. Planning decisions should ensure that any new development in Air Quality Management Areas and Clean Air Zones is consistent with the local air quality action plan."

Noise:

The noise mitigation as set out in the report by Tetra Tech dated 12 May 2021 Ref 784-A118713 and accompanying document titled J420 SuSi Container Concept Review (provided in previous application 20/10440/FUL) must be implemented in full so as to reduce the specific noise from the generators to 55 dBA at 10m distance as measured by a sound level meter in accordance with measurement method BS EN ISO 3744: 2010. The mitigation must be maintained for the lifetime of the use of the generators.

<u>Wiltshire Council's Climate Change Officer</u> – Provided the following comments:

Climate Team have been consulted on the new proposal, and despite the improved energy efficiency of the scheme, comments remain in essence the same.

It is acknowledged that a gas energy generation facility can support the provision of renewable energy (such as solar installations) by providing a source of energy at times when the renewable energy generation is not able to produce enough energy. However, in light of the need to achieve carbon neutrality (as set out in the Climate Change Act 2008, Wiltshire Council's Climate Strategy Discussion Paper and Committee on Climate Change 6th Carbon Budget Sixth Carbon Budget - Climate Change Committee (theccc.org.uk)) gas-fired energy generation would not seem to be an optimal way of achieving a continuous energy supply, from the perspective of its carbon dioxide emissions.

Alternative ways of achieving a continuous supply, such as battery storage, are available but are not mentioned in the supporting documents. However subsequent communication has indicated that there are currently issues with grid capacity in the location of the development, such that battery storage is not being pursued at this time.

Paragraph 4.49 of the Wiltshire Core Strategy states that "The provision of new or improved infrastructure will be positively supported, particularly where opportunities arise through redevelopment or regeneration in sustainable locations, provided that this has no detrimental impact on the environment and contributes towards mitigation and adaptation to climate change".

Whilst it has been argued in the supporting documents that this proposal contributes towards mitigation of climate change, as it supports renewable energy installations, a gas-fired power plant in itself, is not a low carbon technology.

It is clear that burning fossil fuels has a detrimental impact on the environment. Moreover, alternative options exist (e.g., battery storage) that can achieve a similar function whilst having a much lower impact on the environment and thereby making a significantly higher contribution towards mitigation of climate change.

However, it is noted that fossil fuels still currently play a part in the production of electricity and there is acknowledgement in the Energy White Paper (dated December 2020) that the type of facility proposed in this application currently plays a role in providing a reliable source of energy.

It should also be noted that the Energy White Paper indicates that gas peaking plants are not likely to be part of the suite of preferred, low carbon solutions by 2050 (p44).

Notwithstanding the above, it is also recognised that the gas supply may in future be replaced by hydrogen, biogas, green gas or other alternative fuels and with this in mind the developer is encouraged to ensure that the facility, if permitted, is able to adapt to these changing types of fuels through its lifetime.

Wiltshire Council Highways Officer - No objection

I understand that the previous application was refused (not on highway grounds) and I assume that the purpose of this application is to address these issues. I therefore consider that my previous comments relating to the 20/10440 application dated 29 January 2021 are still relevant.

This proposed development would not generate a significant volume of additional traffic on the local highway network, including during the construction phase of the development, details of which are outlined within the Construction Traffic Management Plan (CTMP).

The proposed construction and delivery vehicles will include the following

- 12no. 18m low loader;
- 18no. 15.4m articulated lorry;
- · 1no. 8m tanker lorry;
- 10no. 10m rigid lorry; and
- 1no. 160-300tn Crane.

The CTMP outlines that HGV movements and routing would be from the north. During the operation of the plant, the facility would likely only generate up to three small vans or 4x4 type vehicle per week visiting the site for maintenance and monitoring purposes.

The proposed development proposes a new vehicular access into the site that would have appropriate visibility splays of 2.4m x 43m and an 8m Footway Crossover Type Access. The junction would be able to accommodate a 18m low loader to turn both left and right into and out of the site.

I note that the CTMP suggests that a temporary TRO could be put in place for the 18m low loader deliveries. For the level of movements being detailed over a 4–6-month construction period, a temporary TRO would be disproportionate. I suggest that a planning informative and condition that the CTMP is a documented approved plan, and that site implementation accords with it. The applicant should also be encouraged to contact the Wiltshire Council Area Highway office, to a arrange a scheme and provision of 'no waiting at any time' cones. These cones could be placed on the Public Highway prior to the periods when the 18m low loader/ HGV / crane movements and deliveries are scheduled.

<u>Wiltshire Council Ecology Officer</u> – No comments recevied, but for 20/10440/FUL had no objection subject to conditions and commented:

The Ecological Assessment Report (Avian Ecology dated 13/11/20) provides a suitable assessment and recommendations. Due to the scale and nature of the proposals and the existing habitats at the site, there are no likely impacts to the Bath and Bradford-on-Avon Bats SAC.

Wiltshire Council Drainage Officer - No comments received but had no objections to 20/10440/FUL

Wiltshire Council Conservation Officer – No objection.

The application is accompanied by a heritage assessment which provides an appropriate assessment of the potential impact on heritage assets in the area. The only built heritage asset with an historic connection with the site, is Storridge Farmhouse – which would not be materially harmed by this proposed development. In reaching this conclusion, officers have recognised that the industrial estate and several industrial units are located between the recorded heritage asset and the application site and that the proposed development would have no additional impact on the setting of the listed farmhouse.

8. Publicity

The application was publicly advertised through the display of a site notice at the site and 69 individually posted neighbour notification letters to units located along Kingdom Avenue and to residential properties located along Storridge Road and Hawkeridge Park. The notification letters were also sent to those who made representations in application 20/10440/FUL. The deadline for third party representations was 8 July 2022.

In response to the public notification exercise, 5 letters of objection have been received. The objections and comments are summarised below:

- We are in a climate crisis. This application should be rejected on the grounds that the UK is policy committed to rapidly transitioning to a green energy infrastructure
- We must stop burning carbon compounds. If complete Co2 recovery is not part of the design permission must not be granted
- The gas plant will have a lifespan of at least 25 years during which we are supposed to be reducing our use of fossil fuels
- Fossil fuel power stations generate nitrogen dioxide, a toxic emission known to cause health problems by aggravating respiratory diseases and contributing to the development of asthma.
- The new gas fired power plant would emit apx 3.6 tonnes of CO2 per hour. This is the equivalent of 400 cars driven at 30mph for an hour. The plant will emit at least 9172 tonnes of CO2 per annum (at 2500 hours of use) and has the capacity to emit up to 30843 tonnes of CO2, which would equate to the annual emissions from about 6,700 cars.)

- Battery use is the way forward
- This will add to air pollution, cumulative effect must also be considered
- It is also worth stating that the application for the waste power generation plant at the Hills site 300m south east of this site has been approved since the refusal of the original application for this plant. This is too much pollution and further air quality deterioration for an area which, because of the other businesses around here (dairy, car preparation) already has unusually high levels of pollution due to vehicle movements.

9. Planning Considerations

Section 70(2) of the Town and Country Planning Act 1990 and section 38(6) of the Planning and Compulsory Purchase Act 2004 require that the determination of planning applications must be made in accordance with the Development Plan, unless material considerations indicate otherwise.

9.1 Principle of Development – Use of Employment Site Land

- 9.1.1. The Core Strategy sets out the spatial strategy for Wiltshire and seeks to promote a sustainable pattern of development by directing development to existing settlements and allocated sites to improve self-containment and reduce the need to travel. The Settlement Strategy is set out in Core Policy 1 and the Delivery Strategy is set out in Core Policy 2. The application site is within the limits of development for Westbury and therefore satisfies the first part of the WCS.
- 9.1.2. Whilst there is no specific policy within the WCS for the type of infrastructure proposed in this application, Strategic Objective 6: titled *'ensuring adequate infrastructure is in place to support our communities'* includes the provision of essential infrastructure and support for new and improved infrastructure provided there are no detrimental environmental impacts. Core Policy 3 identifies new energy facility provision as being essential infrastructure.
- 9.1.3. The application site is located within an allocated 'Existing Employment site' under WCS Core Policy 35, which requires allocated sites to be retained for employment purposes within Use classes B1, B2 and B8 to safeguard their contributions to the Wiltshire economy. The proposed use would not fall under these use classes and is considered to be a 'sui generis' use. The proximity of the application site to the built-up area of Westbury (and being set within an industrial estate) is a key driver for the selected location.
- 9.1.4. It is worthy of note that Wiltshire Council has approved five similar gas fired power plants in recent years (following the adoption of the WCS in 2015), in response to the National Grid's urgent requirement to increase the availability of reserve power sources, although there has continually been an acknowledgement that new potential supply has been constrained by the availability of grid connection opportunities which continue to be difficult to secure. However, two of the aforementioned five approved sites have been located within existing employment sites across the County (applications 17/10343/FUL and 17/10832/FUL in Calne and Melksham respectively), and for those two cases, the Council accepted the principle of development of gas-fired powered plants occupying land at an allocated employment site. For this application, the proposal was subject to a fresh consultation with the Council's spatial planning team. Within their response, the following key conclusions have been noted: -

"Whilst industrial in character, the proposed development would not fall within the definitions of development covered by Use Classes B1*, B2 or B8. However, as a form of industrial process (i.e., the burning of gas to generate electricity), it would be reasonable to argue that the proposed development would not necessarily be out of place on what is a largely an industrial estate occupied by a range of industrial type uses".

* Note: The Use Class previously known as B1 no longer exists as it was subsumed into the new Commercial, Business and Service Use Class (Class E) on 1 September 2020 following Government Planning reforms.

Use Classes B1(b/c) remains in operation (correct at the time of writing). B2 and B8 land uses remain in place (at the time of writing).

- 9.1.5. Furthermore, it is accepted that the development would deliver employment through the construction, maintenance and operating phases. It is also material to note that the application site is only being used as a car park/storage area at present which generates, at present, less direct employment compared to what would be delivered by the gas-fired power plant facility.
- 9.1.6. It is also noteworthy to mention that the employment site allocation affected by this application proposal, was originally identified in 2004, and the first outline application for industrial development was approved in 1997. Twenty-four years on, there still remains a significant amount of land within the industrial estate left undeveloped, and specific to this application site, three planning applications have been approved for industrial development, but none have come to fruition. Officers have measured the (Brook Lane and North Arce CP35 allocation) to be approximately 52.3 hectares and calculate that approximately 9 hectares remains completely undeveloped (*this does not include the currently undeveloped land subject to the Northacre application for the Waste Facility under application 20/06775/WCM*). There is a further approximate 2 hectares of land which either has permission for car storage or is simply being used to store cars (using google aerial images) on other land within the CP35 allocation.
- 9.1.7. Officers are satisfied that in this particular case, and mindful of the site extent, this application proposal would not undermine the employment site policy itself and as referenced, there is sufficient residual employment site land for future industrial development. It should also not be overlooked that this proposal is seen as being a temporary facility, and in the longer term, the land could well be re-developed for an industrial unit should market demand prevail.
- 9.1.8. In consideration of the above, officers submit that the principle of development is supported in this instance. Furthermore, the principle of development application 20/10440/FUL was not refused on Core Policies 1, 2 and 35.

9.2 Supporting Energy Supply, Climate Change and moving towards Carbon Neutrality:

- 9.2.1. The application is for a Gas-Powered Standby Generation Facility to support energy supply during times of high demand. Whilst it is accepted that burning fossil fuels in itself is not environmentally friendly, the process still currently plays a part in the production of electricity, and there is acknowledgement in the Energy White Paper (dated December 2020) that the type of facility proposed in this application does play a role in terms of providing a reliable and continuous source of electricity.
- 9.2.2. This is confirmed in the forward from the Prime Minister in the governments Net Zero Strategy: Build Back Greener (October 2021) which states:

"We will make sure what you pay for green, clean electricity is competitive with carbon-laden gas, and with most of our electricity coming from the wind farms of the North Sea or state-of-the-art British nuclear reactors we will reduce our vulnerability to sudden price rises caused by fluctuating international fossil fuel markets." The Secretary of State for Business, Energy and Industrial Strategy continues "At the same time we will reduce greenhouse gas emissions across the economy to reach net zero by 2050."

9.2.3. The Strategy also sets out that:

"we will ensure the biggest polluters pay the most for the transition through fair carbon pricing."

It further states that:

"Our power system will consist of abundant, cheap British renewables, cutting edge new nuclear power stations, and be underpinned by flexibility including storage, gas with CCS, hydrogen and ensure reliable power is always there at the flick of a switch".

One of the key policies is that:

"By 2035, the UK will be powered entirely by clean electricity, subject to security of supply."

- 9.2.4. The Net Zero Strategy also does not have any substantive policy prohibiting the creation of any new gas-powered plants. There are numerous references made to phasing out the installation of gas boilers by 2035, but there is an acceptance that the use of gas remains within the current energy mix and to ensure a security of supply.
- 9.2.5. In the British Energy Security Strategy (April 2022) it states;

"Currently around half of our demand for gas is met through domestic supplies. In meeting net zero by 2050 we may still use a quarter of the gas that we use now..... As a result of our plans, the North Sea will still be a foundation of our energy security but we will have reduced our gas consumption by over 40 per cent by 2030.

Gas is currently the glue that holds our electricity system together and it will be an important transition fuel. We are taking a balanced approach to this unique subterranean asset. There is no contradiction between our commitment to net zero and our commitment to a strong and evolving North Sea industry. Indeed, one depends on the other.

On decarbonisation, the flexibility of gas has underpinned our world-leading rollout of offshore wind and UK gas has a lower carbon footprint well under half that of most imported gas.

We will send clear signals on the role of gas in the transition by:

- The North Sea Transition Authority plans to launch another licensing round in the autumn, taking into
 account the forthcoming climate compatibility checkpoint and the need for energy security. This will
 mean more domestic gas on the grid sooner."
- 9.2.6. The proposed development would not generate electricity from renewable sources, but it has a crucial part to play in terms of making the transition to a low or zero carbon future and crucially stabilise supply which is documented by the Government within EN-1, EN-2, the Energy White Paper dated December 2020 and the British Energy Security Strategy. Officers are satisfied that the type of facility proposed for this Westbury site has a place in the overall mix of energy supply.
- 9.2.7. Energy is vital to economic prosperity and social well-being and so it is important to ensure that the UK has secure and affordable energy. Producing the energy the UK requires, and getting it to where it is needed, necessitates a significant amount of infrastructure, both large and small scale. It is also critical that the UK continues to have secure and reliable supplies of electricity as we make the transition to a low carbon economy. To manage the risks to achieving security of supply the Government has set out within EN1 that:

"we need:

- sufficient electricity capacity (including a greater proportion of low carbon generation) to meet demand
 at all times. Electricity cannot be stored (except for hydro pump storage) so demand for it must be
 simultaneously and continuously met by its supply. This requires a safety margin of spare capacity to
 accommodate unforeseen fluctuations in supply or demand;
- reliable associated supply chains (for example fuel for power stations) to meet demand as it arises;

- a diverse mix of technologies and fuels, so that we do not rely on any one technology or fuel. Diversity
 can be achieved through the use of different technologies and multiple supply routes (for example,
 primary fuels imported from a wide range of countries); and
- there should be effective price signals, so that market participants have sufficient incentives to react in a timely way to minimise imbalances between supply and demand".

9.2.8. In the medium term, the Government outlines within EN1 that:

"we face the challenges of reducing our energy demand, replacing existing power plants due for closure and maximising the economic production of our declining domestic oil and gas reserves. Developing our infrastructure (for example with Smart Grids for electricity) will help us maintain and improve our security and access to competitive supplies, particularly for electricity generation and gas importation and storage. This investment challenge drives much of the reform outlined in the 2010 Annual Energy Statement".

9.2.9. In September 2021, the Government published its draft Overarching National Policy Statement for Energy (NPSE) which sets out the following material observations within para 3.4.4:

"While the Energy White Paper signals a decisive shift away from unabated natural gas to clean energy, this transformation cannot be instantaneous without jeopardising a secure, reliable, and affordable energy system. As illustrated in Fig 3.1, BEIS latest published reference scenario, based on 2019 assumptions, projects that the UK's demand for natural gas will continue to fall to 2025 but will stabilise after that to 2035. There will continue to be demand for natural gas, and therefore a need for the gas infrastructure that supports it, during the transition to a net zero system in 2050 and potentially beyond, as we develop the means to address the carbon dioxide and other greenhouse gases associated with its use, including though the development and deployment of low carbon alternatives".

9.2.10. Under the heading of <u>delivering affordable decarbonisation</u>, paragraph 3.4.9 of the draft NPSE leads on to say:

"Where low carbon alternatives can replace unabated natural gas, we will still need new gas infrastructure. Given the changing nature of the energy landscape, we cannot be certain on the precise role of natural gas, or gas infrastructure, in the future. But the approach we take must remain consistent with our energy objectives".

- 9.2.11. It is important therefore to appreciate that new gas infrastructure should not be seen as running counter to the decarbonisation objectives as gas peaking plants could "be repurposed in the future for use by other gases required to deliver a net zero economy, such as low carbon hydrogen or for transportation of carbon dioxide to storage. Therefore, there is an ongoing need for retaining and developing the infrastructure for importing, storing and transporting gas".
- 9.2.12. Within paragraph 3.4.13 of the draft NPSE, the Government sets out the additional intentions:

"Blending hydrogen into the current natural gas distribution networks (potentially up to 20% by volume) can help support the near-term growth in the supply and demand of low carbon hydrogen. It can also deliver some emission reductions from heat use without requiring changes to domestic appliances. Although trials of up to 20% hydrogen (by volume) in the natural gas network are underway, confirming the specific levels of hydrogen blends that can be used in the natural gas networks requires further work. The Prime Minister's Ten Point Plan published on 18 November 2020 includes a target milestone for government to work with industry to complete all necessary testing to allow an up to 20% blend into the gas distribution network by 2023".

9.2.13. "Looking further ahead, the 2050 pathways show that the need to electrify large parts of the industrial and domestic heat and transport sectors could double demand for electricity over the next forty years. It makes sense to switch to electricity where practical, as electricity can be used for a wide range of activities

(often with better efficiency than other fuels) and can, to a large extent, be scaled up to meet demand. To meet emissions targets, the electricity being consumed will need to be almost exclusively from low carbon sources. Contrast this with the first quarter of 2011, when around 75% of our electricity was supplied by burning gas and coal.

- 9.2.14. Within paragraph 2.2.23 of EN1, the Government fully accepts that whilst "the UK must reduce over time its dependence on fossil fuels, particularly unabated combustion. The Government plans to do this by improving energy efficiency and pursuing its objectives for renewables, nuclear power and carbon capture and storage. However, some fossil fuels will still be needed during the transition to a low carbon economy".
- 9.2.15. Given that the application site, as a location, is considered acceptable in principle, the delivery of this 7.5MW gas peaking energy generation plant deserves considerable weight in the planning balance, and the Department of Energy and Climate Change July 2021 EN1 publication as well as the draft National Policy Statement for Energy, as referenced above, sets out the approach for new energy infrastructure, and fully supports the appropriate provision. The application proposal is also considered to satisfy strategic objective 6 (titled 'to ensure that infrastructure is in place to support communities' as listed on pages 34-35 of the adopted Wiltshire Core Strategy.
- 9.2.16. At appeal, planning inspectors have generally supported the provision of gas-fired power plants (such as appeal ref: APP/V3310/W/20/3263845 (dated May 2021) pursuant to a site in Sedgemoor, whereby the appointed planning inspector concluded that: -
- "The development would contribute to the reliability of the electricity supply at times of peak demand, thus supporting a national move away from fossil fuel generation to a supply based increasingly on renewable energy. So, although it would itself use natural gas, it would constitute associated infrastructure that would support a nationwide shift towards renewable and low carbon energy. Consequently, the proposal would accord with the Framework's aims of supporting the transition to a low carbon future in a changing climate".
- 9.2.17. It is important to note that the above appeal decision acknowledges natural gas is a fossil fuel, but that local peak energy provision would help supplement energy supply at times when renewable energy cannot satisfy the levels of demand, thereby supporting the overall transition to a low carbon future.
- 9.2.18. In another appeal (ref: APP/U1105/W/20/3247638 dated June 2020) pursuant to the installation of a synchronous gas-powered stand-by generation facility in East Devon, the appointed planning inspector set out the following planning judgement:

"The planning balance that applied here is a straight weighing of the benefits of the proposed development against the harm. The overall assessment in this case is finely balanced. The benefits of electricity generation at times of high demand should attract considerable weight in favour of the proposal. The harm to climate change objectives due to GHG emissions from the facility should be given considerable weight against allowing the proposed development. The other matters considered do not weigh significantly in the planning balance. In my judgement, the support the proposed development gains from EN1, which is a relevant material consideration here, notwithstanding that the scheme is not an NSIP*, is sufficient to tip the balance in favour of the proposal".

[Note: NSIP* as referenced above, stands for Nationally Significant Infrastructure Projects, one such example being the proposed Stonehenge/ A303 tunnel].

9.2.19. In addition to the above, and looking at some large-scale gas related energy development proposals, in August 2020 the Secretary of State granted a s37 application for a DCO (Development Consent Order) for a 299MW gas-fired electricity generating station comprising an open-cycle gas turbine (OCGT) in north Lincolnshire. In the previous year, a separate 299MW OCGT gas fired power station was approved by the Secretary of State for Business, Energy and Industrial Strategy (BEIS) – with both large-scale installations

being considered compliant with the Government's overarching national policy statement for energy EN-1 and in recognition fossil fuel extraction and burning is essential to provide the UK with a continuous electricity supply.

- 9.2.20. The Sedgemoor and East Devon cited appeals were similar in terms of scale and nature when compared to the Kingdom Avenue proposal, and these have been specifically reviewed by officers, and consistent with the direction set out within EN1 and the two noted appeal decisions, officers apply considerable weight to the benefits of providing additional energy infrastructure and providing more capacity to support a continuous and simultaneous electricity supply which must be weighed against the acknowledged consequential levels of harm the gas-fired plant would have upon the environment through the use of fossil fuels and the resulting levels of pollution which is assessed within section 9.3 of this report.
- 9.2.21. There is support set out within the NPPF to help increase the use and supply of renewable and low carbon energy. The extent to which this type of facility contributes to a low carbon economy was considered by the appeal inspectors in respect of the aforementioned appeals. It is important to appreciate that if approved and built, the proposal would operate directly under National Grid's Capacity Market which aims at delivering low carbon energy supplies whilst maintaining supply security and minimising costs to the consumer.
- 9.2.22. Many of the letters of representation received by the Council argue that the proposed gas-fired technology is 'obsolete' and that a battery storage or other new technologies would be more appropriate. However, this is not the case as the Government Energy White Paper acknowledges the role of gas-powered peaking plants has in the current energy supply mix. It should not be overlooked either that there is increasing optimism that in the future, these gas-fired facilities could be de-carbonised and retrofitted to function using clean hydrogen (when viable).
- 9.2.23. As far as Wiltshire Council's Climate Change Strategy is concerned, the following insert is taken directly from the WC website which clarifies matters in terms of the Council's commitment to deliver carbon neutrality by 2030.

Overview

In February 2019 we resolved to acknowledge a climate emergency and to seek to make the county of Wiltshire carbon neutral by 2030. A Global Warming and Climate Emergency Task Group was set up to gather evidence and come up with recommendations on achieving net zero. Our Cabinet subsequently committed to also make the council carbon neutral by 2030.

A new carbon reduction strategy will be prepared to enable us to meet these commitments.

The plan will be evidence and data led and a baseline assessment will be undertaken to assist in identifying needs and determining priorities.

It is proposed that the plan will include a community led approach which engages, empowers, enables and communicates with Wiltshire communities and businesses.

Carbon reduction will be a key theme in the council's recovery from COVID-19.

9.2.24. Whilst the Council has a commitment to make the County carbon neutral by 2030, it is important to stress that this is not enshrined within any adopted planning policy. As set out in the paragraphs above this proposal would help the move towards renewable and low carbon energy by ensuring a fully reliable (and local) back up to energy supply to cover for when the existing renewable and low carbon energy supply cannot meet demand. As set out by the Governments EN1 document, "demand for *electricity* must be simultaneously and continuously met by its supply". Until electricity demand can be completely met by low carbon and renewable energy, there will have to be space for this type of development in the energy mix.

- 9.2.25. Reaching the Governments net zero target by 2050 for carbon dependency will require cutting emissions as much as possible and then balancing out all remaining ones by various means including: planting trees and burying CO₂ underground. To avoid any misunderstanding, there may still be a future for fossil fuel beyond 2030 as alternative energy sources like blue hydrogen is produced by maximising fossil fuels, but its environmental impact can be mitigated by capturing and storing greenhouse emissions underground. Green hydrogen, meanwhile, is produced using renewable energy. In sum, and at present, a move towards a carbon neutral future does not necessarily mean the end to using fossil fuels as a resource.
- 9.2.26. On 17 August 2021, the Government launched its plan to introduce hydrogen energy into the energy mix. Government analysis suggests that 20-35% of the UK's energy consumption by 2050 could be hydrogen based. In a related online BBC article titled: "*Hydrogen power offers jobs boost, says government*" which was published on the same day, it quoted Dr Jan Rosenow from the Regulatory Assistance Project, an organisation dedicated towards accelerating the transition to clean energy, who argued that:
- "As the strategy admits, there won't be significant quantities of low-carbon hydrogen for some time. We need to use it where there are few alternatives and not as a like-for-like replacement of gas... Hydrogen for heating our homes will not play a significant role before 2030. The government's strategy shows that less than 0.2% of all homes are expected to use hydrogen to keep warm in the next decade. This means that for reducing emissions this decade, hydrogen will play only a very marginal role".
- 9.2.27. Therefore, the role of hydrogen power will not likely play a significant part in changing our energy mix in the fight against climate change for quite some time, which only reaffirms that in the meantime, there is a necessity to maximise and include fossil fuels within the existing energy mix as the transition to more renewable and alternative energy supply continues.
- 9.2.28. In the Government's Hydrogen Strategy, there is the aim to "work with industry to assess the safety, technical feasibility, and cost effectiveness of mixing 20% hydrogen into the existing gas supply. Doing so could deliver a 7% emissions reduction on natural gas." Officers note that the Strategy does not set out any commitment to ban or end the use of natural gas but there is an 'ambitious' 10-point plan "for 5GW of low carbon hydrogen production capacity by 2030 which could replace natural gas in powering around 3 million UK homes each year as well as powering transport and businesses, particularly heavy industry". It is thus clear that the Hydrogen Strategy will work alongside fossil fuels in the energy mix for the time being.
- 9.2.29. Decision makers when tasked with appraising new energy power plants like this development proposal, must appreciate that if energy demand is not met by existing energy sources, the supply could be compromised which would lead to potentially significant economic and social consequences. When energy supplies are reliant upon larger and more remote power stations, there is some energy lost when passing through large power lines, a risk and consequence that would not occur to the same extent with locally sourced power plants.
- 9.2.30. Officers appreciate that the emerging Wiltshire Local Plan review will *inter alia* focus on the Council's Climate Change approach and progress with appropriate new policies to marry up the Council's abovementioned commitment and ambition to reach carbon neutrality and have development tested against appropriately worded and tested policies. As things stand, this application must be tested against the polices that presently exist, and as set out above, officers are satisfied that the application should be supported, and that substantive weight should be afforded to the delivery of new electricity generation in the planning balance. Officers appreciate that there would be some harm and the following sections respond to the environmental impacts. For the avoidance of any doubt, the insert below is taken from the Council's website which states that carbon reduction will be considered as part of the Local Plan review.

Carbon reduction will be a key theme in our recovery from COVID-19. As well as developing a new carbon reduction strategy, we are carrying out a review of the Local Plan and developing our fourth Local Transport Plan. Carbon reduction will be an integral theme within these documents. We are currently developing a <u>Green and Blue Infrastructure Strategy</u>. From this we will develop a woodland and tree planting policy.

9.3 Environmental Impacts - Air Quality:

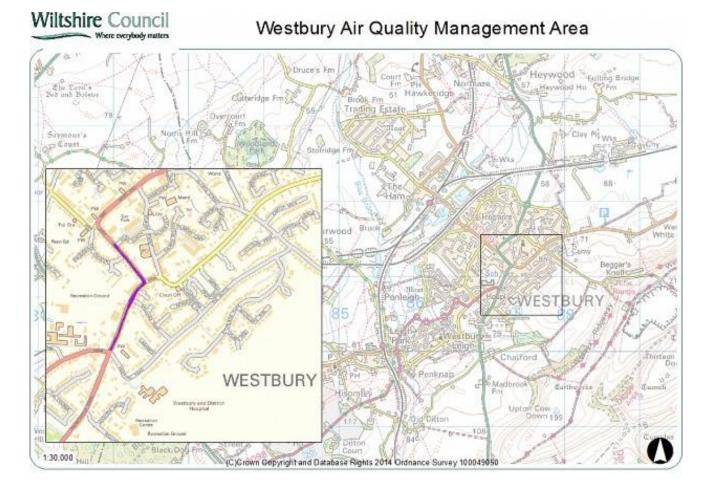
9.3.1. Adopted WCS Core Policy 55 Air Quality sets out that development proposals by virtue of their scale, nature or location are likely to exacerbate existing areas of poor air quality, will need to demonstrate that measures can be taken to effectively mitigate emission levels in order to protect public health, environmental quality and amenity. Mitigation measures should demonstrate how they will make a positive contribution to the aims of the Air Quality Strategy and the Wiltshire Air Quality Action Plan.

Core Policy 55 sets out five options and forms of mitigation which includes criterion v) which states that: -

"where appropriate, contributions sought toward the mitigation of the impact a development may have on level of air pollutants".

9.3.2. The Air Quality Strategy for Wiltshire reported that the "Air quality in Wiltshire is predominantly good with the majority of the County having clean unpolluted air. There are however a small number of locations where the combination of traffic, road layout and geography has resulted in exceedances of the annual average for nitrogen dioxide (NO2) and fine particulate (PM10).

These locations include stretches of the A350 in Westbury, as indicated on the following plan:



9.3.3. An Air Quality Action Plan for Wiltshire is awaiting DEFRA approval, and a specific Westbury Action Plan and an Air Quality SPD are also in preparation. The draft version of the SPD states that: -

"Where developments take place in an AQMA [Air Quality Management Area], mitigation measures must be considered as standard practice, particularly in cases where the development is new and does not replace an existing use. This is especially important where the development has provision for a large number of parking spaces, significantly increasing the number of trips, and/or heating plant. In some cases, it may be necessary to recommend refusal where a development is so contrary to the objectives of the Air Quality Action Plan and Strategy".

- 9.3.4. In this particular case, the planning case officer in conjunction with the Council's Environmental Health officer had extensive dialogue with the applicant and their appointed consultants to address concerns relating to air quality and noise impacts (noting that the noise impact is addressed in the next section of this report). This direct negotiation resulted in the applicant submitting additional information and a cumulative impact assessment which took into account the impact from the approved application 19/10947/FUL (at Hawkeridge Road, Westbury) and the application 20/06775/WCM (North Acre Energy from Waste Facility, Stephenson Road, Westbury) in addition to appraising the level of air pollution that would be created by this proposal.
- 9.3.5. The Council's Environmental Health officer has dutifully considered the noise and air quality submissions and following a careful appraisal of the cumulative impact assessment, it has been concluded that because there is an impact in an AQMA i.e. a projected increase in the levels of nitrogen dioxide that has exceeded the national objective set by the Environment Act 1995 (as amended in 2021), the impact is considered to be significant. However, this impact can be mitigated in the form of a developer financial contribution of £15,120.00 which would go towards funding "A12 Junction optimisation at A350" comprising improvements to be made to the roundabouts in Westbury; where the A350 meets the B3098 (Bratton Road) and where the A350 meets the B3097 (Station Road) aimed at reducing air pollution within the town by reducing idling time/congestion, and therefore reduce emissions. The applicant was advised of this mitigation necessity, and agreed to enter into a s106 to secure this financial contribution should members endorse the officer recommendation.
- 9.3.6. Members will remember from the 9 March 2022 Committee, that application 20/10440/FUL would have had a greater environmental impact producing more nitrogen dioxide which would have resulted in a s106 contribution of £23,333,31. The applicants have informed Officers that an appeal to the Planning Inspectorate has been submitted (on the 6-month deadline) but that at the time of writing the Council is awaiting written confirmation of its receipt from the Planning Inspectorate.
- 9.3.7. The reason for the s106 financial contribution decreasing from £23,333.31 to £15,120.00 is due to the change in the gas engines which are now more efficient and less polluting. As set out by the Council's Environmental Health Officer, "The principle of calculating a financial contribution is to identify the mitigation measures required to offset the additional 'residual' pollutant contribution from the development within the affected AQMA, and then costed, with a fairly related contribution to those costs being sought."
- 9.3.8. Application 20/10440/FUL was refused for the following reason;

The proposal, by reason of its scale and nature in proximity to the Westbury Air Quality Management Area, would exacerbate an area of existing poor air quality. The proposed mitigation measure would not, in practice, offset the nitrogen dioxide emissions effectively and would therefore fail to make a positive contribution to the aims of the Air Quality Strategy. The proposal would also, therefore, fail to protect public health, environmental quality and amenity contrary to adopted Wiltshire Core Strategy Core Policy 55

In this new application the scale and nature of the proposal has changed whereby "the engines have an increased electrical efficiency of 42.5% which will subsequently result in a lower exhaust gas flow rate and lower NO2 emissions. This is an increase in efficiency of 0.9% on the previous scheme." This is an important material change.

- 9.3.9. In the 20/10440/FUL application, officers sought counsel opinion from Christopher Boyle QC (which was received on 11 February 2022) and annexed at the end of this report. Revised advice has not been sought for this application because key questions, which centred on the environmental effects, have already been answered. The first key point to note from the high-level legal opinion is that the predicted Nitrogen Dioxide impact associated with this development on the Westbury Area Quality Management Area (AQMA):
- "...is not concerned with the Council's carbon-neutral pledge".
- 9.3.10. Secondly, it is important to acknowledge that the NPPF and the WCS does not set out what methodology should be used to assess any financial contribution to mitigate impacts on an AQMA. The Counsel Opinion also states that the Council is not required to use the DEFRA "emissions factors toolkit", and it should be noted that the Council has not enshrined the toolkit into its adopted or supplementary planning policy framework. Whilst the toolkit has some useful applications, it has some critical limitations and specific to this application, the legal advice is not to use the toolkit on the basis that:
- "..the calculation through the Toolkit may be entirely unrelated to the necessary mitigation measures identified to respond to the increased NO2 levels predicted in the Westbury AQMA (either too high, or, indeed, too low). By Reg 122 of the CIL Regulations, any contribution sought and secured in the s.106 obligation must meet the statutory test of necessity.

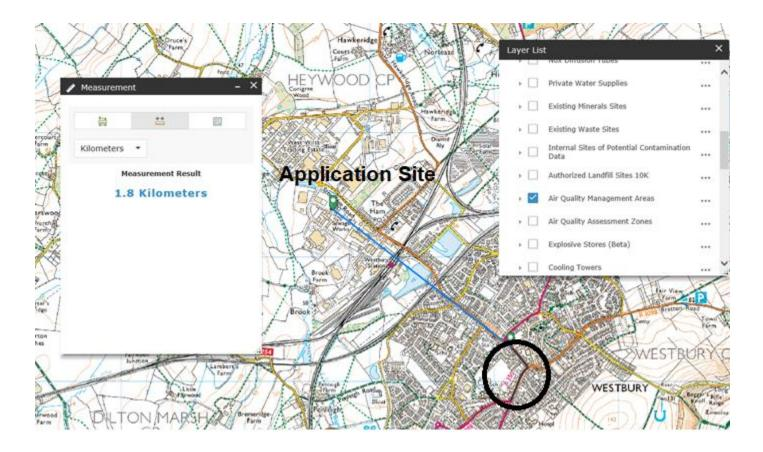
I do not comment on the actual calculation of the sum mentioned; I merely observe that the principle is to identify the mitigation measures required to mitigate the additional NO2 contribution within the AQMA, and then costed, with a fairly related contribution to those costs being sought. I understand that is the approach that has been taken."

- 9.3.11. Members will be aware that any developer obligation must satisfy three legal tests, as set out in the CIL Regulations (s122(2) and NPPF paragraph 57 (to name two sources) which directs decision makers that they must only be sought where they meet all of the following tests:
- They are necessary to make the development acceptable in planning terms;
- They are directly related to the development; and
- They are fairly and reasonably related in scale and kind to the development.
- 9.3.12. The expert in-house Public Protection advice leads to the conclusion that the impact this development at Kingdom Avenue would have upon NO₂ levels within the AQMA would not be insignificant; but, as reported, can be suitably mitigated through traffic optimisation measures to reduce NO₂ levels overall. For the avoidance of any doubt, the mitigation being recommended here would be off-site, but would deliver more public benefit by reducing the levels of Nitrogen Dioxide within the AQMA. As set out within the reported consultation section for the public protection/environmental health response to this application, the associated quantified nitrogen dioxide levels have been calculated as 0.026 µg/m3 (0.04 µg/m3 in 20/10440/FUL), which with the developer obligation secured, the Council would have money to direct towards traffic optimisation works at two roundabouts in central Westbury and within the AQMA to deliver air quality betterment through reducing NO₂ levels by some 1.2 µg/m3, which in turn, would deliver betterment to residential receptors currently experiencing particularly high NO₂ levels.
- 9.3.13 In addition, and mindful of the three legal tests cited above, officers have been directed by the requirement that for any planning obligation:
- "...there needs to be a connection between the monies sought and the mitigation measures to be undertaken, just as there needs to be a connection between the mitigation measures and the impact otherwise predicted...It must be identifiable that the monies will go to measures relevant to the predicted impact and that contributions can be pooled to enable that package to be delivered."

- 9.3.14. As far as air quality is concerned, based on the evidence and expertise provided, officers submit that the environmental impacts would be materially reduced through securing the cited planning obligation to such a degree that an air pollution effect-based refusal reason would not be considered defendable on appeal, and that it could expose the Council to a costs for unreasonable behaviour.
- 9.3.15. Pursuant to the above, the Government sets out clear parameters for decision makers when refusing planning permission. Within paragraph 55 of the NPPF, the Government directs that

"Local planning authorities should consider whether otherwise unacceptable development could be made acceptable through the use of conditions or planning obligations. Planning obligations should only be used where it is not possible to address unacceptable impacts through a planning condition".

9.3.16 Officers are very keen to deliver betterment in all forms and appreciate that this form of development would produce some air pollution, and that the additional use of fossil fuels weighs against the application. However, the delivery of the proposed power plant to support electricity supplies merits significant weight; and as reported above, securing a developer contribution of circa £15k for the referenced air quality improvement project, would contribute towards providing air quality betterment which also merits significant weight in the planning balance and determination. The sum quoted would not, however, solely fund the traffic optimisation project, but there is no reason why the cost of the works could not be funded by CIL receipts as well as through s106 obligations, if the authority decided to deliver the improvement works as a priority (and not necessarily wait until all monies are secured through developer obligations). Ultimately the decision on it and when the traffic optimisation project is delivered is a matter for the Council to make in terms of its infrastructure priorities. In simple terms, the applicant is willing to fund a reasonable proportion of the costs.



9.3.17 this application has been subject to extensive assessment and officers have engaged widely to gain a full appreciation of the effects and impacts of the development proposal; and officers are satisfied that the identified mitigation would deliver tangible air quality improvements within the AQMA. The application site is

not located within Westbury's AQMA, and is instead, some 1.8km to the north-west as shown above using a green pin drop marker located to the southwest of the Ham – with the designated AQMA being highlighted within the black circle.

- 9.3.18 Planning officers are satisfied that there is a necessity to secure developer contributions from the applicant to be enshrined within a s106 legal agreement which would need to be sealed prior to the issuing of any planning permission, for the sum quoted being £15,120.00 to fund the identified project that would deliver air quality betterment. The applicant has confirmed a willingness to enter into a legal agreement with the Council and to pay this sum should members decide to endorse this recommendation. However, in the absence of any agreement, should members decide to refuse planning permission for substantive planning reasons, the lack of a sealed s106 should be included as an additional reason for refusal (although it should be acknowledged that at any subsequent appeal stage, the applicant would be entitled to produce a Unilateral Undertaking at their own cost which would need to be shared with the Council and the appointed planning inspector to address the legal obligation, if the applicant remains minded to agree to such a financial burden, which would subsequently remove the reason for refusal).
- 9.3.19 On the basis of the above, the Council's Planning and Public Protection officers (and supported by legal advice) consider that with the appropriate mitigation, this application is compliant with adopted Wiltshire Core Strategy Core Policy 55, its objectives, and the Framework, including paragraph 186 which sets out that "opportunities to improve air quality or mitigate impacts should be identified, such as through traffic and travel management, and green infrastructure provision and enhancement.

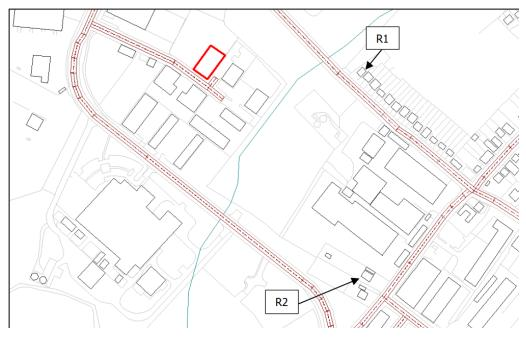
9.4 Environmental Impacts – Noise and Neighbouring Amenity:

- 9.4.1. None of the third-party representations received from local residents occupying residential properties along Storridge Road or Hawkeridge Park have specifically cited concerns over noise. Only one objection from an adjacent industrial unit on Kingdom Avenue has objected; but has not specifically raised noise objections (as previously raised in application 20/10440/FUL).
- 9.4.2. Noise mitigation measures were submitted for application 20/10440/FUL which have been resubmitted for this application, within document reference 784-A118713 dated 12 May 2021 which proposes the fitting of silencers on the generators, which when applied would result in a generator noise of 55dB at 10m distance, which is considered acceptable in public protection terms. The following inserts refer to the noise assessment which is further explained in paragraph 9.4.3.

Table 1.0 BS 4142 Noise Assessment for Generators

Ref	Representative Background L _{A90}		Specific Noise Level	Dating Lavel dD/A)	Rating Level Relative to Background dB(A)	
	Daytime	Night-time	dB(A)	Rating Level dB(A)	Daytime (Ground Floor)	Night-time (First Floor)
R1	36	35	33 Ground Floor 33 First Floor	35 35	-1	0
R2	40	40	19 Ground Floor 21 First Floor	21 23	-17	-17

Figure 3.2 Receptor Locations



9.4.3. In appraising the projected level of noise on the nearest residential receptors (R1 being No 25 Storridge Road and R2 being a property known as 'Crosslands' on Brook Lane), the noise assessment concluded that: -

"the predictions presented within Table 1.0 [included on the previous committee report page], noise levels at the Receptors are no greater than 1dB below the background noise levels during the daytime and equal to or below the background noise levels during the night-time".

- 9.4.4. The submitted details state that in a worst-case scenario, the gas-fired power plant would be in use for approximately 3000 hours in any given year (approximately 8.2 hours a day) and would be expected to be called upon at times of peak demand to supplement the national grid (which is typically during the day-time and early evening). Whilst night-time operations cannot be completely ruled out, this would most likely be the exception rather than the rule when the background noise levels would be typically lower. However, the noise assessment, with the aforementioned silencers being fitted to the generators, the noise levels from this proposed facility would not exceed the background noise levels. The Council's environmental health officer is satisfied that the proposed development would harmfully impact neighbouring residential amenities, with the closest dwelling being over 200m away distant.
- 9.4.5. With the mitigation measures in place resulting in a noise level of 55dB at 10m, officers are furthermore satisfied that such noise levels would not result in materially harming the business operations within the existing industrial estate which as previously referenced is an allocated employment site where various land uses are encouraged including B1, B2 and B8 uses (with Class B1(a) uses being deleted and subsumed into a new Use Class E on 1 September 2020, whereas Use Classes B1(b and c) remain in operation). B2 uses include heavy industry and manufacturing processes; and whilst the noise and disturbance impact of any potential new industrial development would still be fully appraised, based on the details submitted and appraised, officers are satisfied that the proposed development would not be materially harmful or incompatible with the existing adjoining buildings and uses.
- 9.4.6 As far as noise impacts are concerned, the proposal is considered compliant with the Adopted WCS, the (NPSE) Noise Policy Statement for England and the NPPF.

9.5 Highways Impacts

9.5.1. No highway-based objections or concerns are raised by officers. The development is predicted to generate a moderate volume of vehicle movements during the construction period which is targeted to last for 4–6-months – with the following detail within the submitted Construction Traffic Management Plan which officers recommend should be subject to a bespoke planning condition.

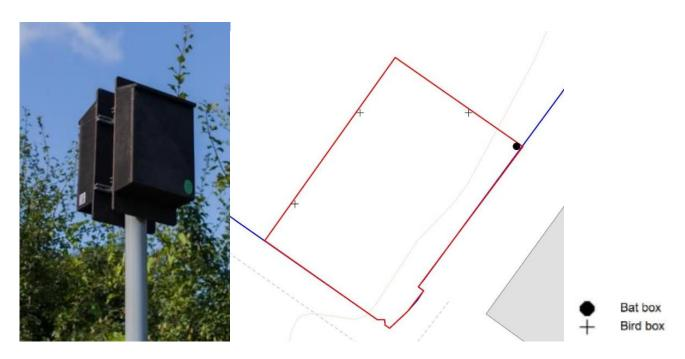
Projected Traffic Generation During Construction:

- 12no. 18m low loader;
- 18no. 15.4m articulated lorry;
- 1no. 8m tanker lorry;
- 10no. 10m rigid lorry; and
- 1no. 160-300tn Crane.
- 9.5.2. The above quoted level of vehicle movement for this development proposal would not result in unacceptable impacts to highway safety or residual cumulative impacts to warrant a refusal of planning permission (NPPF para 111 refers).
- 9.5.3 Following the construction period, the facility would not require significant traffic generation, and would only require visits by site operatives and for maintenance purposes comprising of up to three small vans or 4x4 type vehicles per week.
- 9.5.5 No highway-based concern is raised to the proposed new vehicular access, subject to conditions and the development would be compliant with adopted WCS policy and highway standards and the NPPF.

9.6 Impact upon the setting of a local Heritage Asset, flood risk and ecology impacts

- 9.6.1. Section 66 of the Planning (Listed Buildings and Conservation Areas) Act 1990 requires 'special regard' to be given to the desirability of preserving a listed building or its setting. The only heritage asset with an historic connection with the site is Storridge Farmhouse which is located approximately 435m to the west of the application site and there is little/no intervisibility. Also, on the intervening land, there are a number of industrial buildings which has led officers to conclude that this application proposal would have no material impact or harm on the setting of the listed farmhouse and would have no impact its historic significance.
- 9.6.2. The application site is within flood zone 1 and officers have no concerns to report on drainage grounds.
- 9.6.3. The Council's ecologist reviewed the ecology submission for this application and concluded that there would be no likely impacts to the Bath and Bradford-on-Avon Bats SAC and no ecology-based concern has been raised.
- 9.6.4. The application site is currently just land filled with hardcore and has no bio-diversity value. However, Paragraph 174 (d) of the NPPF encourages where possible, that planning decisions contribute to the natural environment by providing net gains for biodiversity. Given that the site would remain a compound with a hard top surface, officers have sought to secure the provision of one bat box and three bird boxes. The bat box

would be pole mounted and the bird boxes would either be pole mounted or secured to the boundary security fence as shown on the following inserts.



Bat Box example and indicative proposed locations of the bat and bird boxes

10. Conclusion

Officers acknowledge that the burning of gas to fuel this proposed power plant facility would increase the level of air pollution relatively close to an area that has recorded exceedances of the annual average levels for nitrogen dioxide (NO₂) and fine particulates (PM10). However, following lengthy negotiations with the applicant and their appointed consultants, and direct engagement with colleagues within the Council's Public Protection team, planning officers are satisfied with a combination of planning conditions and a planning obligation to secure a developer contribution, mitigation measures would substantively reduce the environmental effects pursuant to noise and air pollution – to enable the application to be compliant with the adopted Wiltshire Core Strategy Core Policies 55 and 57 and with the National Policy Statement for England (NPSE) and the National Planning Policy Framework (NPPF).

Officers also fully acknowledge that whilst there is a long-term ambition to reduce reliance on fossil fuels and reach a position of carbon neutrality by 2050, the use of fossil fuels in the energy mix remains an essential and viable option to meet peak electricity demand. The use of fossil fuel for power generation is supported by the Government and recent appeals evidence that gas-fired power generation facilities form part of the energy supply mix. They are not obsolete, and in this particular case, the proposal is not considered contrary to national or local planning policy, and consequently, officers recommend that members endorse the recommendation to approve the application subject to the following:

11. RECOMMENDATION:

That the committee delegates authority to the Head of Development Management to grant planning permission subject to the planning conditions and informatives listed below following the completion of a s106 legal agreement to secure a £15,120.00 developer contribution towards the cost of air quality mitigation.

Planning Conditions:

1. The development hereby permitted shall be begun before the expiration of three years from the date of this permission.

REASON: To comply with the provisions of Section 91 of the Town and Country Planning Act 1990 as amended by the Planning and Compulsory Purchase Act 2004.

2. The development hereby approved shall be for a temporary period of 25 five years, which shall begin when any part of the gas peaking generation plant is first operated. Prior to the end of the temporary period all the buildings, structures and plant forming the development shall be removed, and the land restored to its former condition within 6 months, in accordance with a scheme of work that shall first have been submitted to and approved in writing by the local planning authority.

If the site ceases to be used for electricity generation within the 25-year temporary period, all the buildings, structures and plant hereby permitted shall be removed, and the land restored to its former condition within 6 months of its last use, in accordance with a scheme of work that shall first have been submitted to and approved in writing by the local planning authority.

REASON: In the interests of the visual amenities of the area.

3. The development hereby permitted shall be carried out in accordance with the following approved plans:

Covering letter, Planning Statement, Site Location Plan, Existing Site Plan, Proposed Site Plan, CCTV Elevation Plan, Gate and Fence Elevation Plan, Gas Kiosk Plan, Electrical Sub-Station plan, Oil Tank Plan and Elevations, Proposed Access Junction Layout Plan, Gas Engine Elevation with Stack Plan, Transformer Details, Gas Engine Plan and Isometric View, Electrical Substation Elevation Plans, Swept Path Analysis Plan;

Air Quality Assessment, Noise Assessment (dated November 2020), Tetra Tech 784-A118713 Statement dated 12 May 2021, J420 SuSi Container Concept Review;

Ecological Assessment (dated 13 November 2020), Bio-diversity Enhancement Strategy (with updated bat and bird box site plan) – dated 20 October 2021; Construction Management Plan and Heritage Assessment - All received 20 May 2022

REASON: For the avoidance of doubt and in the interests of proper planning.

4. Prior to first operation the noise mitigation as set out in the report produced by *Tetra Tech dated 12 May 2021 (Ref 784-A118713)* and accompanying document titled *J420 SuSi Container Concept Review* shall be implemented in full so as to reduce the specific noise from the generators to be no more than 55 dBA measured at 10m distance as measured by a sound level meter in accordance with measurement method BS EN ISO 3744: 2010. In addition, the stated noise mitigation shall be maintained as such in perpetuity (or for the lifetime of the use of the generators, and that any replacement generators have the same silencers applied and be subject to the same noise mitigation).

REASON: In the interests of protecting neighbouring uses and amenity from potentially adverse levels of noise

- 5. The development hereby approved shall not commence until additional information to support the Construction Traffic Management Plan has been submitted to the Council and obtained its written approval pursuant to the following:
 - a. A site plan detailing the parking of vehicles of site construction contractors, site operatives and visitors:
 - b. Loading and unloading of plant and materials;
 - c. Storage of plant and materials used in constructing the development;
 - d. Full details of wheel washing facilities;
 - e. Full details of Measures to control the emission of dust and dirt during construction;
 - f. Submission of pre-condition photographic surveys of the adjacent highway;
 - g. The applicant should contact the Wiltshire Council Area Highway office to agree and arrange a scheme of no waiting cones to be placed on the Public Highway in relation to 18m HGV low loader / crane deliveries, in accordance with the swept path analysis (appendix 1).

Thereafter, the agreed details and the Construction Traffic Management Plan dated November 2020 shall be adhered to throughout the construction period.

Within 1 month of the development being brought into first use, post-condition photographic surveys of the adjacent highway shall be submitted to, and approved in writing by the local planning authority.

REASON: To minimise detrimental effects to the neighbouring amenities, the amenities of the area in general, detriment to the natural environment through the risks of pollution and dangers to highway safety, during the construction phase.

NOTE: Pursuant to requirement f) listed above, the applicant should note that the Highway Authority will pursue rectification of any defects identified by the highway condition survey which can be attributed to the site construction traffic under the provision of S59 of the Highways Act.

6. No part of the development hereby permitted shall be first brought into use until the access, turning area and parking spaces have been completed in accordance with the details shown on the approved plans.

REASON: In the interests of highway safety

7. No part of the development shall be first brought into use, until the visibility splays as shown on the approved proposed access junction layout plan (providing 2.4m x 43m visibility) have been provided with no obstruction to the visibility at or above a height of 0.6m above the nearside carriageway level. Thereafter, the visibility splays shall be maintained free of obstruction at all times.

REASON: In the interests of highway safety.

8. Prior to the development hereby permitted first being brought into use, provision shall be made within the site for the disposal of surface water so as to prevent any surface water discharge onto the public highway.

REASON: In the interests of Highway safety

9. The development hereby permitted shall not be first brought into use until the proposed fencing to fully enclose the site has been erected on site and shall be maintained as such in perpetuity.

REASON: In the interests of site security and safety.

10. The development shall be carried out in strict accordance with the Ecological Assessment Report (produced by Avian Ecology, dated 13 November 2020)

REASON: For the avoidance of doubt and for the protection, mitigation and enhancement of biodiversity.

11. No external lighting shall be installed on site until full details of the new lighting, including specification and application and lux levels have been submitted to and approved by the Local Planning Authority in writing. Any such submission should be informed by the ecological conditions and how any proposed lighting would impact bat species and habitat.

REASON: To safeguard bats and their habitat.

12. The development hereby permitted shall not be first brought into use, until the bat and bird boxes as detailed within the Biodiversity Enhancement Strategy and as shown within 'Figure 1 bird and bat box locations plan', have been installed on site and thereafter, are retained and maintained for the entirety of the 25-year temporary permission as set out within condition 2.

REASON: In the interests of providing biodiversity betterment and supporting bat and bird habitat.

13. The site shall not be used for the generation of electricity for more than 3,000 hours in any 12-month period. The operator shall maintain a record for all the hours of using the onsite facility and generator runtimes, and the operator shall make this available to the local planning authority upon request.

REASON: To ensure the creation/retention of an environment free from intrusive levels of noise and activity in the interests of the amenity of the area.

14. No more than 5 generators, each with a maximum specification of up to 1.5MW engines, shall be installed and operated with the site facility.

REASON: To define the terms of the development

Planning Informatives:

- 1. The application involves creation of a new vehicle access. The consent hereby granted shall not be construed as authority to carry out works on the highway. The applicant is advised that a licence will be required from Wiltshire's Highway Authority before any works are carried out on any footway, footpath, carriageway, verge or other land forming part of the highway. Please contact our Vehicle Crossing Team on vehicleaccess@wiltshire.gov.uk and/or 01225 713352 or visit their website at http://wiltshire.gov.uk/highways-streets to make an application.
- 2. The applicant should contact the Wiltshire Council Area Highway office (central) (01225 712810) / centralhighways@wiltshire.gov.uk to arrange a scheme of 'no waiting' cones to be placed on the Public Highway in relation to 18m HGV / crane deliveries, in accordance with the swept path analysis (appendix 1).